



Amine Haoui amine@sensysnetworks.com

What are Those Markings in the Pavement?





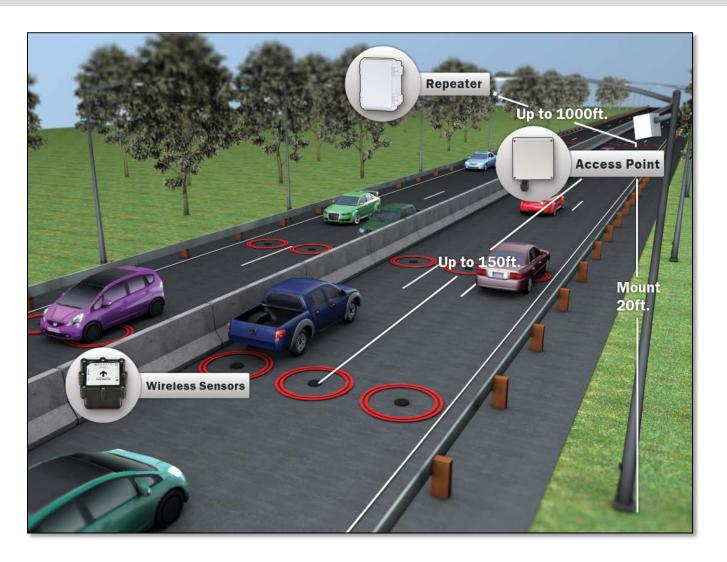
A More Modern Solution





A Typical Installation

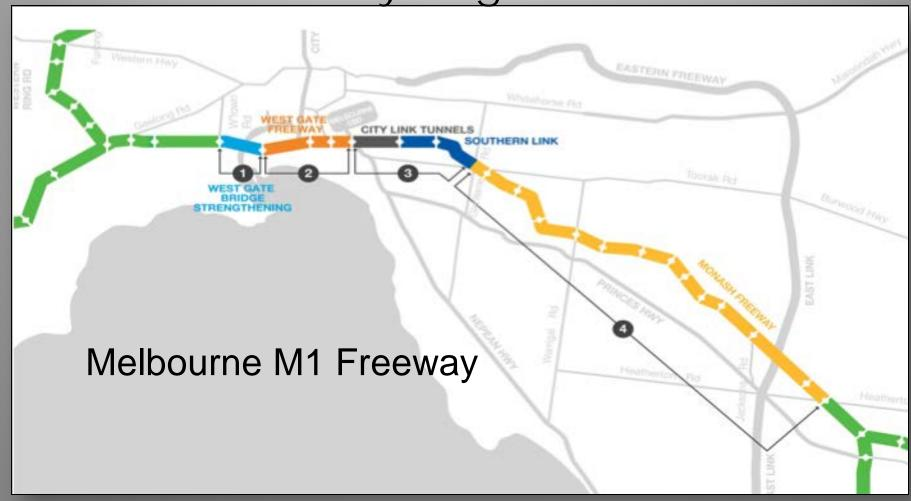




Enabling Road Management

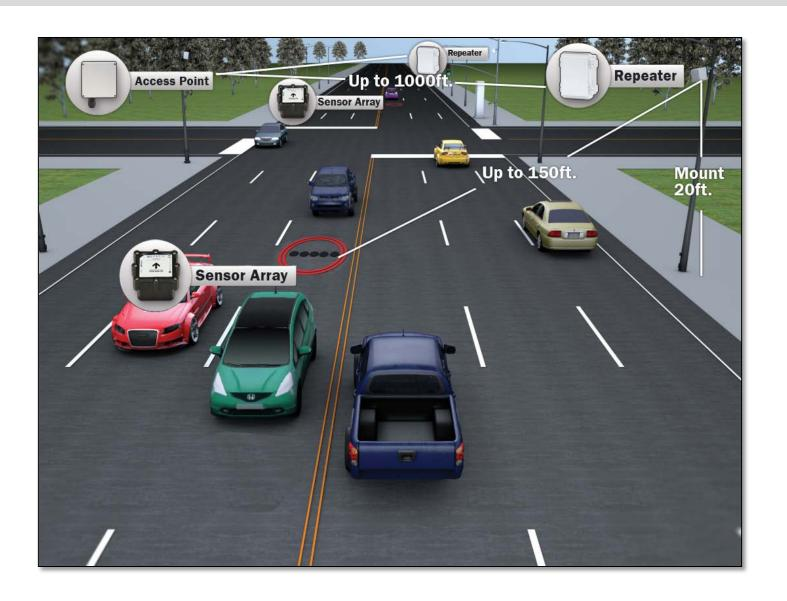


On A Very Large Scale



Vehicle Re-Identification





St Louis Arterial Travel Time System





Travel Route Optimization

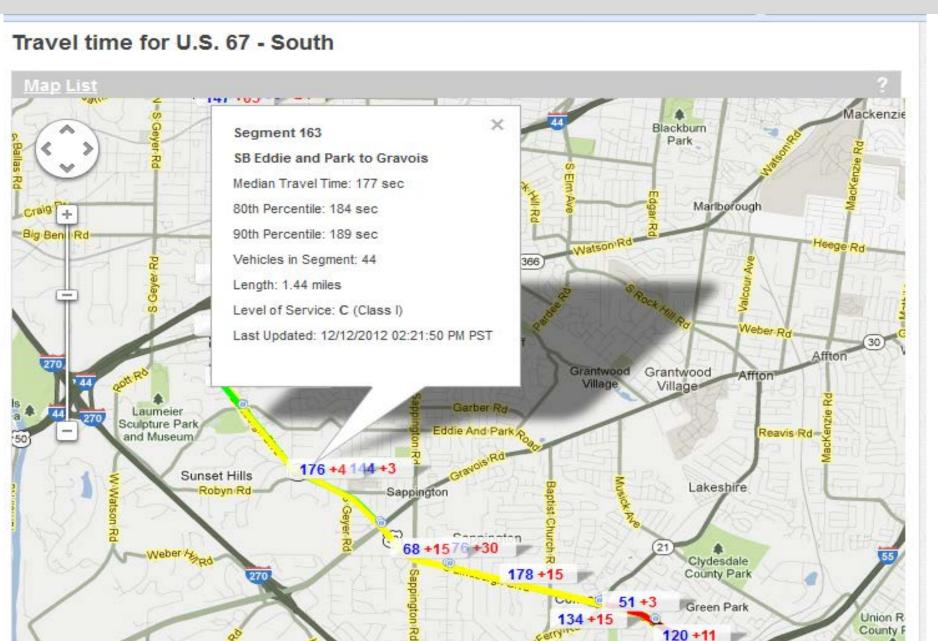


- Real time
- Accurate
- Reliable
- High praise from traveling public



Performance Measures

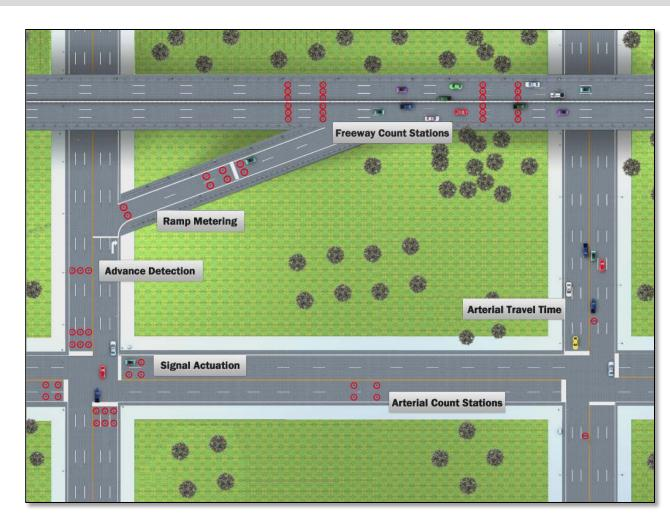




New Reality: Data Poor to Data Rich

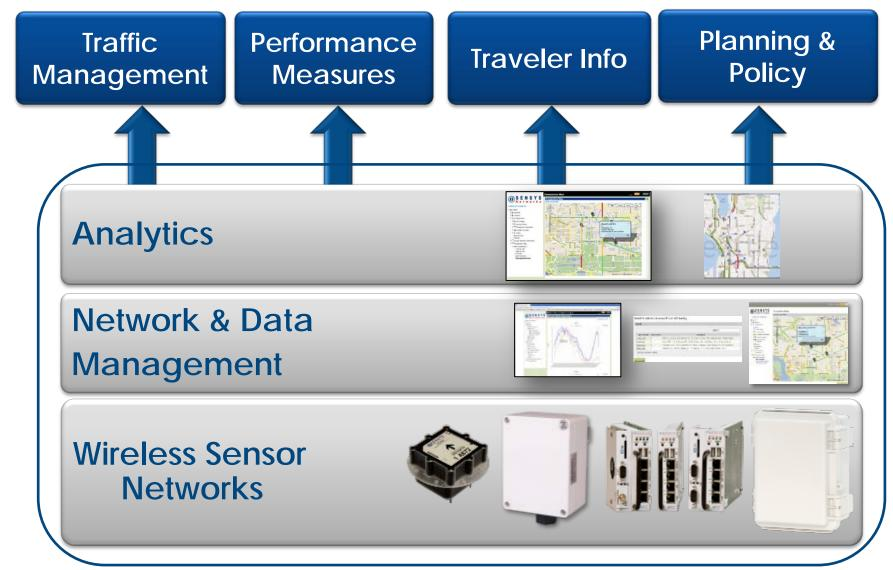


- Instrument entire regions in weeks
- Rich new set of data
- Near-zero maintenance



Analytical Foundation for Smarter Transportation







Thank You

Amine Haoui amine@sensysnetworks.com